

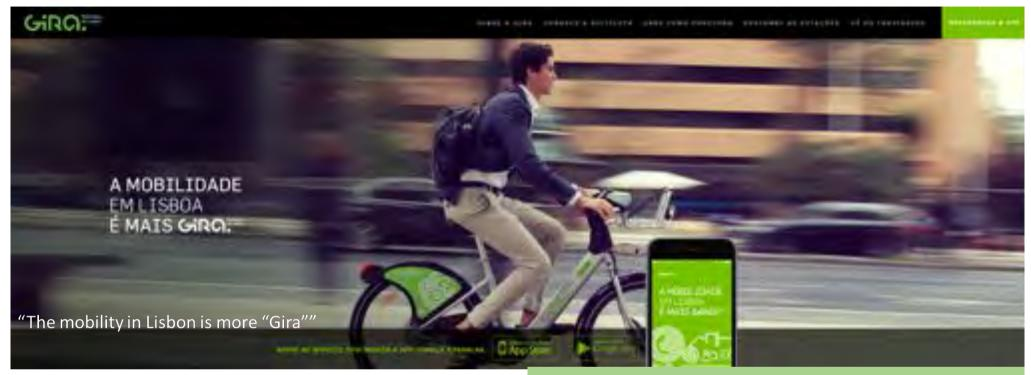


2008-2019

103 km existent cycleways 200 km planned cycleways

2019-2021






Started in 21/06/2017


















Mobility Services

smartphone, the new transport mode


















360 Cars (50% eCars) | 900 eMotos | 2000 eBikes | 6000 eScooters



sustainable, shared, electrical, connected





City management based on soft regulation:

• National legal framework (Road Code, Law 47/2018

• MoU

• Creation of the sharing community:

• meetings with all operators every 2 weeks

• formal instructions (parking, data, events...)

• informal contact in a daily base

• Parking infrastructures (bike parks and hotspots)

• Cycling network reinforcement (200km by 2021)

• Enforcement (focus on delicate situations)

Regulation (being prepared)

Working with partner institutions
 (IMT, DECO, ASAE, blind people associations...)
 LISBOA

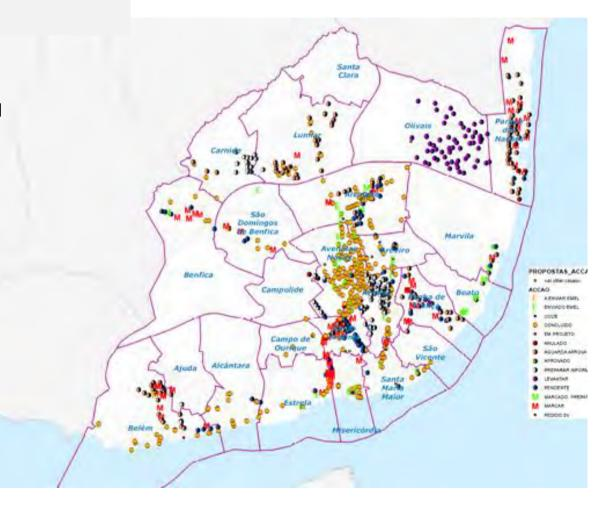


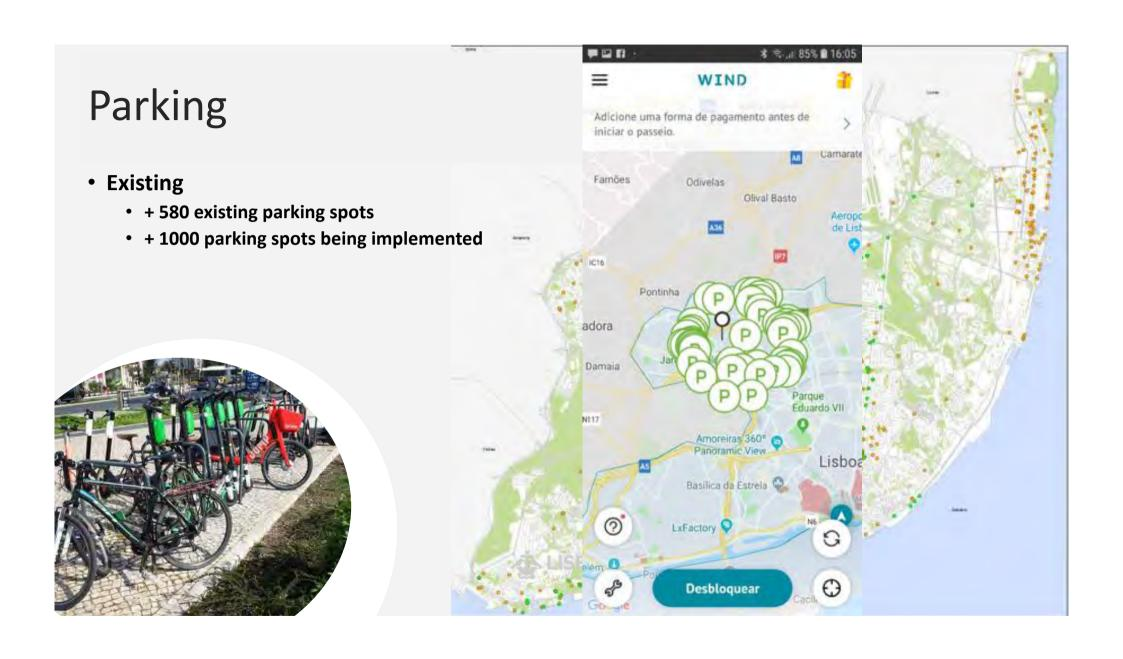


Parking

- Existing
 - + 617 existing parking spots
 - + 1000 parking spots being implemented



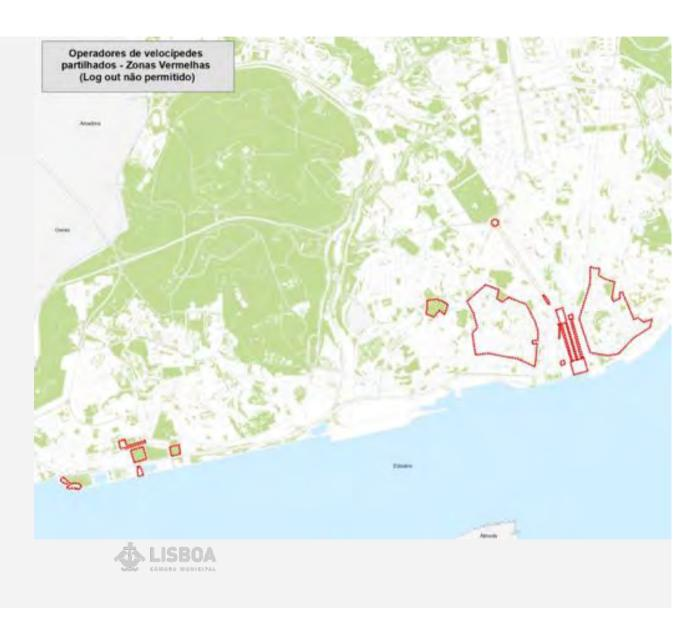




Parking

- No Parking Zones (red zones)
 - historical neighborhoods
 - pedestrian streets
 - monumental squares
 - some gardens

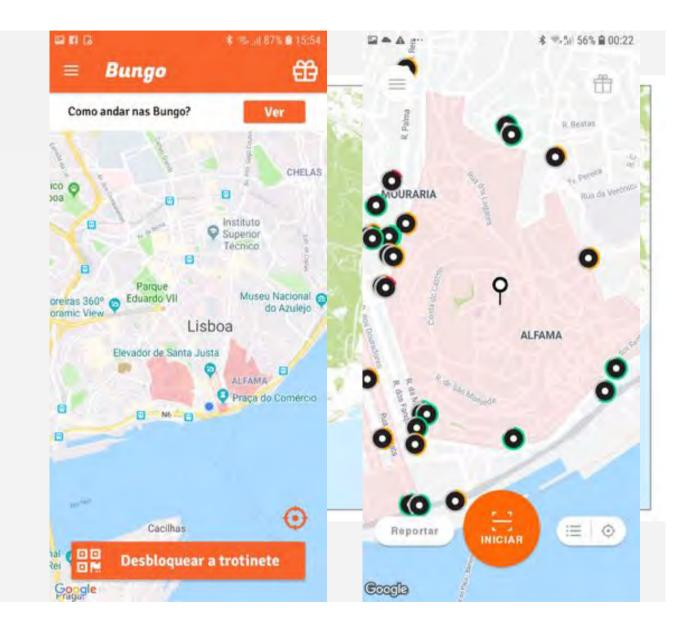






- No Parking Zones (red zones)
 - historical neighborhoods
 - pedestrian streets
 - monumental squares
 - some gardens



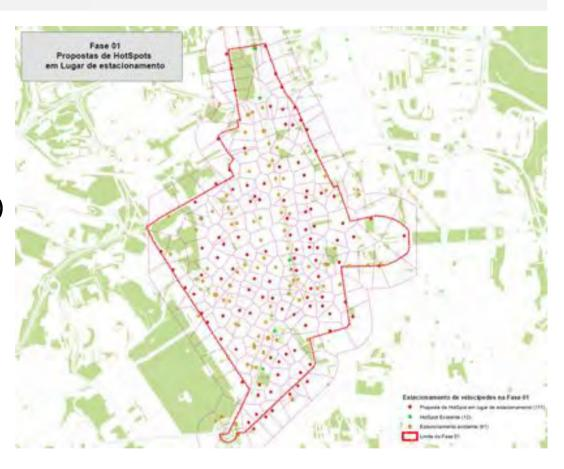


Parking

Goals

- High density virtual station zones
- 1600 car parking places being reallocated
- 1 parking spot / building block façade (150 m)

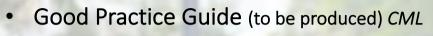












- #PartilhaLisboa common campaigns, website and promotions CML and all service providers
- Monthly street event "Viver a Rua" for promotion and try-out of shared vehicles CML and all



In resume ... What we are doing?

- Transforming Public Space
- Revolutionizing Public Transport
- Constructing a Mobility Ecosystem
- Creating Active Communities
- Developing Open Data Policies
- Fostering Innovation

All Made of Lisboa



More and more users of Cycles







